

Crediton Town Council

Page 22

Minutes of the Crediton Town Council Meeting, held on Tuesday, 19th July 2016, at 7pm, at the Council Chamber, Market Street, Crediton

Present:

Cllrs Mr F Letch (Chairman & Mayor), Miss J Harris, Mr A Wyer, Mrs H Sansom,

Mr D Webb and Mr J Downes.

In Attendance:

Mrs Clare Dalley, Town Clerk

Mr Jonathan Tricker 1 member of the public 1 member of the press

Absent:

Cllr Miss J Walters

1607/73 To receive and accept apologies

It was resolved to receive and accept apologies from Cllrs Mr M Szabo, Mrs L Brookes-

Hocking, Mr N Way and Mr W Dixon (Proposed by Cllr Letch)

1607/74 Declarations of Interest

Cllrs Letch & Downes declared that as members of more than one authority, that any views or opinions expressed at this meeting would be provisional and would not

prejudice any views expressed at a meeting of another authority.

1607/75 To receive a presentation from Mr Jonathan Tricker on Crediton Traffic Study – Full

Report.

Cllr Letch welcomed Mr Tricker to the meeting. Mr Tricker presented his Crediton

Traffic Study report, a copy of which is attached as Appendix One.

It was **resolved** for the Clerk, accompanied by Cllr Wyer and Mr Tricker, to meet with Devon County Council Highways Officers and Mr Walford, CEO for Mid Devon District Council, in order to present the Crediton Traffic Study Report and discuss a multiagency approach to what measures can be taken to address traffic issues in the Town.

(Proposed by Cllr Letch)

1607/76 Public Question Time

No questions from the public

1607/77 Order of Business

It was **resolved** for agenda item 19 'To discuss a letter received from a resident regarding the increase in racism in the country and our community following the EU Referendum and agree any actions' to be deleted from the agenda following advice

from the Police. (Proposed by Cllr Letch)

1607/78 Chairman's and Clerk's Announcements - To receive any announcements which the

Chairman and Clerk may wish to make.

The Town Clerk announced the following:

The health and social care consultation has been deferred until Spring 2017.

Th

• There has been a spate of vandalism at the Bandstand and she is working with multiple agencies, the Police and the school regarding this.

The Mayor announced it had been a busy month with him attending the following:

- 23rd June Exeter, East and Mid Devon Local Police Area Award Evening
- 1st July Engaged and Resilient Communities Workshop
- 2nd July The Mayor's Surgery in the morning and the Churches Housing Action
 Team (CHAT) Big Sleep Out in the evening.
- 7th July The Anaerobic Digestion Plant site inspection
- 9th July Henry IV in the Town Square
- 11th July Crediton Congregational Church to discuss Mid Devon District Council's reaction to refugees
- 13th July CISCO meeting to listen to PCSO Melanie Smith, who is a Migrant Support Officer
- 14th July Judging of the Crediton Floral Crediton Competition
- 15th July 'How to become an effective 21st century Councillor' training event
- 17th July Opened Shobrooke Fun Day

The Mayor advised he will be visiting Avranches this coming weekend for a civic dinner.

Town Council Minutes – To approve and sign the minutes of the Crediton Town Council meeting held on Tuesday, 21st June 2016, as a correct record. Copies had been circulated with the agenda. It was resolved to approve and sign the minutes of the Town Council meeting held on 21st June 2016, as a correct record. (Proposed by Cllr Harris)

1607/80 Matters Arising

There were no matters arising.

1607/81 To receive, and to ratify the decisions therein, the minutes of the

- Policy & Forward Planning Committee meeting held on 5th July 2016
 It was resolved to receive and to ratify the decisions therein, the minutes of the Policy & Forward Planning Committee meeting held on 5th July 2016. (Proposed by Cllr Wyer)
- Property & Allotments Committee meeting held on 12th July 2016 A copy of the minutes had been issued with the agenda. It was resolved to receive and to ratify the decisions therein, the minutes of the Property & Allotments Committee meeting held on 12th July 2016. (Proposed by Clir Harris)

1607/82 Mid Devon District Council – Planning Applications

Mid Devon District Council, the determining Authority, has asked for comments from this Town Council on the following planning applications:

Reference: 16/00611/FULL

Proposal: Conversion and extension of existing reservoir building to dwelling and

formation of new access to serve the existing utilities

Location: Reservoir at NGR 282480 100906, George Hill, Crediton, EX17 2DT

R

Applicant: Peninsula Properties, Peninsula House, Rydon Lane, Exeter, EX2 7HR

All Councillors declared a personal interest in the application as the Town Council owns property adjacent to the application site.

It was **resolved** to recommend NO COMMENT on the grounds that the Council owns property adjacent to the application site. (Proposed by Cllr Letch)

Reference: 16/00949/TPO

Proposal: Application to crown lift and remove 4 lower branches overhanging garden

from one Oak tree protected by Tree Preservation Order 4/18/99/TP7

Location: 3 Southfield Drive, Crediton, EX17 2ET

Applicant: Mr D Snell, 3 Southfield Drive, Crediton, EX17 2ET

It was resolved to recommend NO OBJECTION as long as MDDC's Tree Officer's professional opinion is that the work is necessary. (Proposed by Cllr Harris)

Reference: 16/00549/FULL (Neighbouring authority)

Proposal: Erection of an agricultural livestock building (832 sqm.)

Location: Land and Buildings at NGR 277081 96434 (Shortacombe Farm), Yeoford,

Crediton, EX17 5HG

Applicant: Mr D Coren, J Coren & Sons, 1 Shortacombe Farm, Yeoford, Crediton, EX17

5HG

It was resolved to note the application. (Proposed by Cllr Letch)

Reference: 16/01040/HOUSE

Proposal: Retention of domestic workshop Location: 57 High Street, Crediton, EX17 3JX

Applicant: Mr J Clark, 57 High Street, Crediton, EX17 3JX

It was resolved to recommend NO OBJECTION. (Proposed by Clir Harris)

Reference: 16/01004/FULL

Proposal: Change of use from Class B8 (industrial unit) to Class D2 (Assembly and

Leisure), and alterations to North elevation to enable disabled access

Location: Unit 3. Westward Business Centre, Mill Street,

Applicant: Mr C Ferris, The Trustees of the MAP Pension Plan - C R Ferris, Ladyroyd, 12

Busker Lane, Scissett, Huddersfield, West Yorkshire, HD8 9JU

It was resolved to recommend NO OBJECTION (Proposed by Clir Letch)

1607/83 Mid Devon District Council – Planning Decisions

It was **resolved** to note that Mid Devon District Council, the determining Authority, has APPROVED the following applications with conditions as filed. (Proposed by Cllr Letch)

Reference: 16/00624/HOUSE
Proposal: Erection of extension

Location: 12 Creedy Road, Crediton, EX17 1EW

Applicant: Mr & Mrs A Palmer, 27 Alexandra Way, Crediton, EX17 2EA

Th

Reference:

16/00628/HOUSE

Proposal:

Erection of extension and alterations to dwelling to improve accessibility

Location:

14 Creedy Road, Crediton, EX17 1EW

Applicant:

Ms R Daniells, 14 Creedy Road, Crediton, EX17 1EW

Reference:

16/00736/HOUSE

Proposal:

Erection of a single storey side and rear extension to include garage

Location:

Bray, Western Road, Crediton, EX17 3NB

Applicant:

Mr S & Mrs C Whetton, Bray, Western Road, Crediton, EX17 3NB

Reference:

16/00679/HOUSE

Proposal:

Erection of two storey extension after demolition of existing

Location:

Wallbrooke, Crediton, EX17 3DB

Applicant:

Ms Philippa Pounder, Wallbrooke, Crediton, EX17 3DB

Reference:

16/00716/ARM

Proposal:

Reserved matters for the erection of 3 dwellings and construction of new

vehicular accesses

Location:

Orchard Cottage, Churchill Drive, Crediton, EX17 2DW

Applicant:

Mr T Newstead, Moorview Homes Ltd, Mardale, Copplestone, Crediton,

EX17

1607/84 Devon County Council – Planning Applications

Devon County Council, the determining Authority, has asked for comments from the Town Council on the following planning applications:

Reference:

DCC/3878/2016

Proposal:

Two classroom extension, alterations to the kitchen (including facade alterations), New MUGA, New ramp to the old youth centre building and

associated landscaping and tree works

Location:

Crediton Haywards Primary School, East Street, Crediton, EX17 3AX

It was resolved to recommend APPROVAL. (Proposed by Clir Harris)

1607/85

Accounts Due for Payment and Receipts – To examine and agree the accounts due for payment, receipts and bank transfers for the period 22nd June 2016 to 19th July 2016 inclusive and to receive the bank reconciliation. The schedule of payments and receipts had been issued prior to the meeting. The Clerk drew Councillors' attention to a payment of £5.00 to Lloyds Bank. She explained this was a recent charge that Lloyds had introduced for business banking. The Clerk advised that she had not received notification of this payment and had therefore raised a complaint with Lloyds. Lloyds had advised that notification had been issued in February and the charge was nonnegotiable, however, as the Council had not received notification, the bank agreed to make an ex-gratia payment of £15.00 to cover 3 months costs. This was reflected on the receipts schedule. The Clerk advised that she had undertaken detailed research into community 'business bank accounts and the only bank that appeared to offer free banking services, which meet the the Town Council's needs is the Co-op Bank. It was resolved for the Clerk to move the Council's bank accounts to the Co-op with immediate effect in order for the Council to avoid any bank charges. (Proposed by Cllr Wyer)

Th

It was **resolved** to approve the payments totalling £2,470.81, receipts totalling £278.79 and bank transfers to date totalling £175,070.27 and accept the bank reconciliation, copies of which had been attached to these minutes as Appendix Two. (Proposed by Cllr Harris)

To receive a list of outstanding debts owed to Crediton Town Council. The documentation relating to this item had been issued prior to the meeting. It was resolved to note the outstanding debts of £3.35, a copy of which is attached to these minutes as Appendix Three (Proposed by Cllr Letch)

1607/87 Budget Review – To review the budget for the year to date. A copy of the budget sheet which had been circulated prior to the meeting is attached as Appendix Four. It was resolved to note the budget sheet and the information contained therein. (Proposed by Clir Harris).

To receive a report from the Council's internal control checkers, following the monthly random inspection and agree any actions. A copy of the reports had been issued with the agenda. It was resolved to note the reports with no further actions. (Proposed by Clir Harris)

To resolve to grant the Clerk designated authority to make routine payments during the Council's Summer recess. It was resolved to grant the Clerk designated authority to make routine payments and to move the Council's bank account during the Council's Summer recess. (Proposed by Clir Harris)

To resolve to grant the Clerk in consultation with Cllrs Letch and Harris designated authority to comment on planning applications during the Council's Summer recess. It was resolved to grant the Clerk in consultation with Cllrs Letch and Harris designated authority to comment on planning applications during the Council's Summer recess. (Proposed by Cllr Wyer)

1607/91 Councillor Reports - At the discretion of the Chairman, to receive reports from Councillors (Town, District, and County) and representatives of the Council - strictly for information only

Cllr Wyer reported:

- The Newcombes Meadow Community Group now had the money needed to repair the zip wire in the park.
- He had received reports that the Roman Catholic Church of St Boniface is asking for £40,000 to allow access for the builders to complete the much needed work at Hayward's School. Cllr Letch said he would contact Father Michael for clarification.
- 1607/92 Correspondence and Matters To Note To receive Council correspondence and matters to note as detailed below Copies of the correspondence and matters to note had been issued with the agenda.



Correspondence

- 1. NALC Fly the Flag for the Commonwealth in 2017
- 2. DCC Road Closure, Penton Lane
- 3. SWW Road Closure application for Crediton
- 4. Landscore VIP Lunch
- 5. DCC Road Closure, Church St
- 6. P Heal AD Plant Site Visit
- 7. CAHMS Battle of the Somme Talk
- 8. Purple Angel Dementia Awareness Meeting 12th July
- 9. Mr & Mrs Whiteley Objection to application 16-00774-FULL
- 10. MDDC Planning Committee Agenda
- 11. J Clifford Response re Plans
- 12. P Norrey Devolution Bid
- 13. Devon CCG Workshop 17th May 2016
- 14. MDDC Agenda for Community Well Being PDG
- 15. L Conyngham International Vigil on Square
- 16. Devon County Council Disabled Parking & Control of Waiting Amendment Order
- 17. S Walford MDDC Newcombes Meadow, Crediton
- 18. MDDC Surgery update
- 19. C Dalley AD Plant Site Visit
- 20. M Gleed Letter re Broken Pavement
- 21. Devon Communities Together Big Lottery Fund
- 22. Royal Devon & Exeter NHS Foundation Trust New Chief Executive
- 23. MDDC Proposed site visit, AD plant at Lords Meadow
- 24. MDDC Agenda for Audit Committee
- 25. DCC Road Closure, Mill Street
- 26. R Nicholls CCW Meeting 14th July
- 27. MDDC Agen 'a for Decent & Affordable Homes PDG
- 28. DALC Annual Conference

Matters To Note

- 1. MDDC Agenda, Extraordinary meeting 29 June 16
- 2. Lloyds Bank Charges to business accounts
- 3. MDDC Summons & Agenda Council Meeting 29th June 2016
- 4. MDDC Press Release, Recycling performance figures
- 5. Boniface Link Minutes 27th June 2016
- 6. Sustainable Crediton Newsletter Issue 72
- 7. Tarka Rail Association Magazine Issue 48
- 8. MDDC Mid Devon Talk
- 9. The Year in focus
- 10. NALC Newsletter July 2016
- 11. DCC Fairer funding, devolution revolution, have your say
- 12. Devon Communities together Devon assoc. for renewable energy
- 13. MDDC Press release, MD cabinet formally endorses devolution negotiations
- 14. MDDC Council responds to latest Junction 27 proposals
- 15. MDDC Press Release, Devon Rotary Youth Games
- 16. Devon Senior Voice Newsletter Issue No. 30



- 17. NHS Devon CCG's monthly newsletter
- 18. R Nicholls e-mail to Councillors
- 19. DCC Travel & Transport Connect July 2016
- 20. R Nicholls letter to press
- 21. NHS Your future Care Newsletter
- 22. MDDC Press Release, Give or Take event to reduce landfill
- 23. Citizens Advice July Newsletter
- 22. Business brought forward

It was resolved to note the correspondence and maters to note. (Proposed by Clir Letch)

1607/93 Business brought forward

At the direction of the Chairman, to report on matters not on the agenda and for information only.

Clir Downes:

- Had received complaints that trees had been cut down at Westward Business
 Centre and Blagdon during bird nesting season.
- Requested a change to the subject header when Town Council meeting documentation is sent electronically.

1607	/94	C	ose
100/	774		USE

The meeting closed at 7.54 pm.

			1.1.1	
Signed		Dated	20/9/16	
	(Chairman)		7	•

1111













CREDITON TOWN CENTRE TRAFFIC & URBAN REALM STUDY

Issues, Opportunities and Design Concepts

July 2016 [3™ Draft]
Author — Jon Tricker

Print size A3 Landscape



About the Author

Jonathan is a transport planner and urban designer and a resident of mid Devon, living close to Crediton. He has an interest in the quality, function and design of the local environment.

In his professional capacity, Jonathan is the Southwest Director at Phil Jones Associates (PJA) and runs the Bristol and Exeter Offices. PJA are a leading independent design based transport planning consultancy and market leaders in street design.

He is a flexible and innovative engineer with 20 years commercial experience in transport and urban design, focusing on urban and development planning. Jonathan's core work involves project management, transport inputs to masterplans and development projects and urban realm projects.

Jonathan has a strong understanding of the critical relationships between urban design, transportation, spatial planning, and delivery. This has been developed as a result of his extensive and relevant work on a number of complex urban development projects across the UK and Ireland. He had led leading urban design projects in Plymouth, Taunton, Bristol Temple Quay and numerous projects in London. He has worked on leading public realm schemes including BBC World at Broadcasting House and Liverpool Lime Street Gateway.

He is a Member of the Urban Design Group, Member of the Devon Design Review Panel and SW Housing Excellence Design Review Panel.

Jonathan Tricker BEng (Hons), MCIHT 07917 436933

jontricker@philjonesassociates.co.uk



Crediton Today

The impact of traffic on smaller town communities, especially close to the edge of major areas of population like Exeter, is the main source of concern for many Town Councils across the country. The erosion of pedestrian space, and the consequent reduction in pedestrian and informal activity and movement within towns has serious implications for the economic and social viability of smaller communities. Without informal connections and gathering places, urban life can retreat indoors and turn away from streets and public spaces. This in turn erodes the distinctive qualities of place and sense of community on which long term investment and confidence in Devon town communities depends.

This is especially significant for the historic town of Crediton. Located on an important traffic route, and providing one of the few roads between Exeter and North Devon, the quality of the town's architecture and public spaces is being increasingly eroded by traffic pressure. The proximity of industrial estates contributes to the higher volumes of HGV's, and the town lies on a number of commuter routes to Exeter and the M5. Although the County recently opened the Crediton Link Road serving the industrial estate, the route has not significantly changed traffic patterns on the main High Street.

The future success of Crediton partly depends on its unique qualities and urban fabric. However, Crediton is under pressure for development for housing growth and other edge of settlement uses. In this context, the Town Council has sensibly embarked on the preparation of a Neighbourhood Plan to guide and influence its future over the plan period. Extensive local discussions have confirmed traffic as a key issue.

Study Aims & Approach

This report aims to explore ways to manage the impact of vehicles, and to retain and enhance the coherence and quality of the historic town. The report seeks to highlight and examine and illustrate a range of small and larger scale measures, capable of implementation over time as resources permit, that would together influence traffic speeds and change driver expectations, enhance walkability, improve safety, minimise noise and physical damage, and maintain the distinctive qualities and coherence that underpins the attractive character of the town.

Traditional traffic engineering measures, such as signage, road markings and speed limits, have had limited effect in addressing the impact of growing traffic in places like Crediton. Despite its reasonably compact layout and small scale, the town continues to generate high volumes of local car trips, especially to the primary schools, leisure centre and out of town supermarket. This may be partly due to its large rural catchment, land use dispersal, but the poor quality and lack of connectivity of the pedestrian environment is clearly limiting the town's potential.

Conventional traffic engineering responses are unlikely to address the fragile balance between traffic and the historic context. A more locally responsive strategy, drawing on the distinctive characteristics of the particular community, is therefore a logical step for the Town Council. More successful projects like Town Square are needed to improve Crediton as a place to live and work.

In seeking fresh approaches, Crediton is not alone. Across the UK, as well as in other parts of Europe, new ideas and principles are being explored and tested. These draw on a growing understanding of safety and driver psychology, as well as on practical experience gained in other rural town areas. This study builds on recent best practice and policy advice in this field, tempered by the reality of increasingly limited budgets available to highway authorities. It takes account of local development issues and the aspirations of the many partner organisations with an interest in Crediton. Above all, it is intended to inspire and encourage greater involvement and participation by local residents and businesses in the design and management of the roads and streets in Crediton, and to understand how these might protect the town's special qualities.



Initial Observations

Crediton is a very historic linear market town on an important route between Exeter and Barnstable. The High Street, framed by a fine mixture of buildings provides the natural focus for the town centre. The High Street is of generous width, and lined with some attractive Georgian and Victorian architecture. The town has a solid, if fragile, local economy dependent to a large degree on the industrial estate, its rural farming communities and out commuting to Exeter and other larger settlements.

Over time, increases in traffic volumes, of speeds, and in the size and weight of goods vehicles have badly eroded the intrinsic qualities of Crediton High Street. Highway measures, installed in response, have further undermined its character and public spaces. One success is Town Square, located north of the High Street and is a great example of transformation and placemaking in action.

Traffic speeds are particularly problematic on the approaches to the High Street. These lack clear points of entry or transition between the higher speed highways, and the lower speed context of the town centre. This is especially evident on the approach from the northwest near QE Upper School. As a result, the pedestrian environment leading to the town centre is surprisingly poor, reducing the willingness of residents and visitors to walk or cycle to local destinations or their ability to cross the road safely.



Historic Crediton Streetscene, circa 1950

There is a reasonable quantity of on-street parking and loading in the core High Street area. This is important for driving local trade. There are several off-street car parks, but at some distance from the centre and a steep walk in places.

The poor pedestrian environment and unsatisfactory off-street parking locations diminishes the value of such parking. Pedestrian crossings are few in number, poorly located and do not coincide with pedestrian desire lines.

Study Focus

This study has focused on the busy high street area and the key gateways to the town. It is these areas where conflict is highest between motorised traffic and pedestrians and their relationship with the surrounding urban environment.

These areas are shown below and described on following pages on a area by area basis;

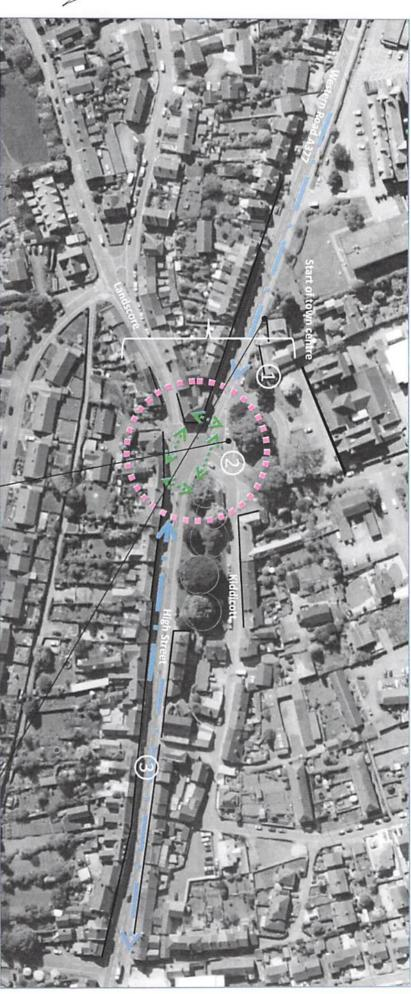
- 1 Western gateway
- 2 Core retail area
- 3 Haywards & Church Area
- 4 East gateway
- 5 Leisure Centre Area

For each area, the current situation is **analysed and problems identified**. For each area, a 2nd page presents **possible solutions** in the form of a design concept sketch, which are illustrated with examples of similar built measures from other places.



Crediton Map (Areas of Focus)






Western Road provides access to Crediton. There are a number of clear traffic issues, which are annotated and described below;

- (1) Fast approach speeds the speed of traffic due to the straight and wide nature of Western Road creates conflict with the start of the town centre near QE Upper School. These speeds are incompatible with a large school with heavy footfall and crossing requirements.

 (2) Excess carriageway there is a clear excess of carriageway
- Excess carriageway there is a clear excess of carriageway space at the junction with Kiddicott. This creates long pedestrian crossing distances and means narrow pedestrian footways.
- (3) Long straight road the High Street heading towards Crediton Congregational Church is straight and encourages higher vehicle speeds, which are incompatible with a local High Street.



Pedestrian movement near QE Upper School







The core retail area starts near Greenway and extends eastwards. Pedestrian intensity is observed to be highest in this area. Identified issues and observations include;

- High vehicle speeds incompatible with narrow 2-phase informal crossing.
- Unmet pedestrian crossing demand creating road danger for those choosing to cross near busy Tesco metro and bus stop.

 Informal crossing cars often stop for pedestrians here
- Informal crossing cars often stop for pedestrians here, (showing that driver behaviour can be changed by context)
- Busy junction, often difficult to egress.

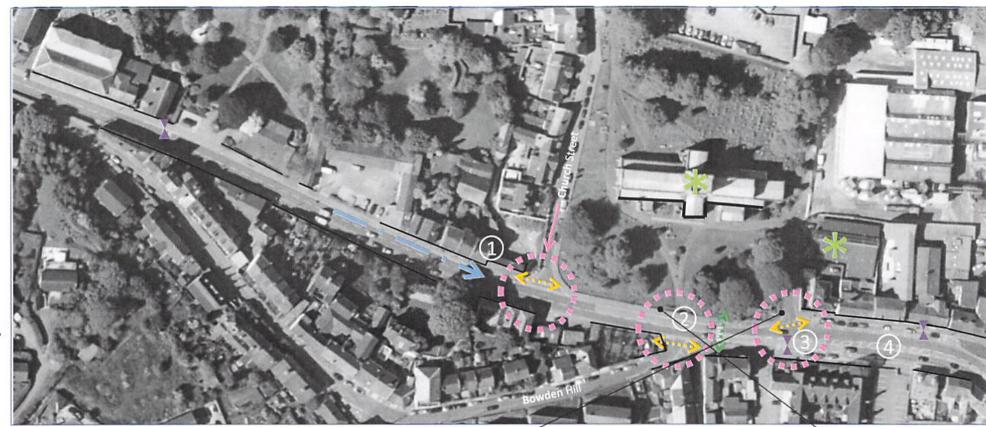
 Town Square is high pedestrian attractor
- Town Square is high pedestrian attractor but the square lacks legibility or signage from the High Street.
- Single Pelican crossing on High Street is well used.



On street parking on High Street (note steep camber)



Informal Pedestrian crossing with fast traffic approaching



The area of High Street near Bowden Hill is less retail focused and contains a number of community uses and some houses and other businesses. Issues include

- 1. High approach speed (downhill), creating danger at junctions and for pedestrians
- 2. Zebra crossing serving church, school and arts centre.
- 3. Heavy HGV turning.
- 4. Wide carriageway with excess guard railing

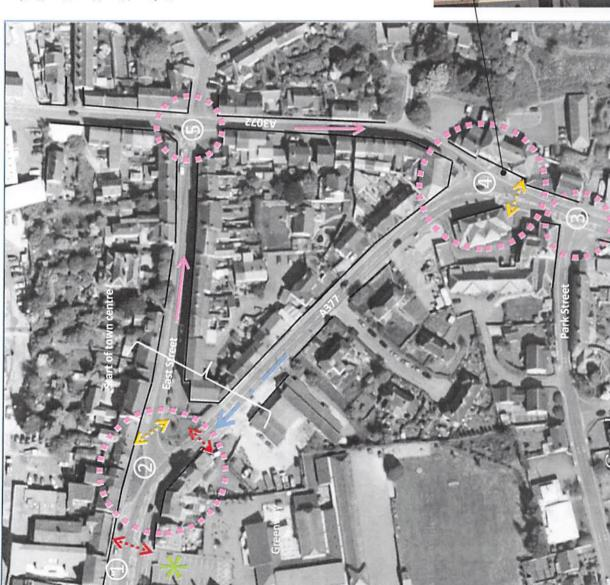


Wide carriageway zone



Zebra crossing near church





The area is characterised by the East Street gyratory and one-way system on East Street and Mill Street. Key issues include;

- 1. Unmet crossing demand near bus stops road is very difficult to
- 2. Large junction space (heavy right turn), severance, under utilised
- greenspace.

 Busy junction (poor sight lines), access to neighbourhood and QE Lower School.
 - Key town gateway space but currently scruffy.
 - 5. Historic crossroads



Problematic junction (issue 4)



This area is characterised by a mix of historic streets (Mill Street) and more modern warehousing, bulky retail and modern highway engineering. Issues include;

- **Busy junction** (Morrisons)
- Excess carriageway / unmet pedestrian movement at Blagdon Terrance
 - Recent town gateway mini roundabout (heavy traffic engineering)
- Busy Leisure centre junction with new link road / unmet pedestrian movement

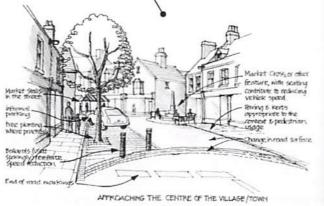


Design Concept - Western Road Gateway

The Western gateway will benefit from a strong gateway feature near QE Upper school to slow higher traffic speeds (red) prior to the gateway junction with Landscore / Kiddicott (2)

Key measures

- 1 Speed reduction measures
- 2 Gateway and public realm improvements, combining school access, junction and greenspace
- 3 Further speed reduction measures

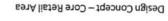




Example of gateway place marker and speed reduction

Example of Gateway public realm at Gloucester Docks slows traffic





trees with enhance the area and drive trade. further crossing opportunities and greening the streets with space to reduce crossing distances and slow traffic. Creating The core retail area will benefit from reduction in carriageway

Key Measures

I – Changes to junction control and pedestrian crossings

2 - Streets tree in parking area

3 - Central median, entry treatment and informal crossings


4 - Central median, street trees to parking area

5 - Changes to junction control (roundel)

6 - Showcase changes using existing built scheme

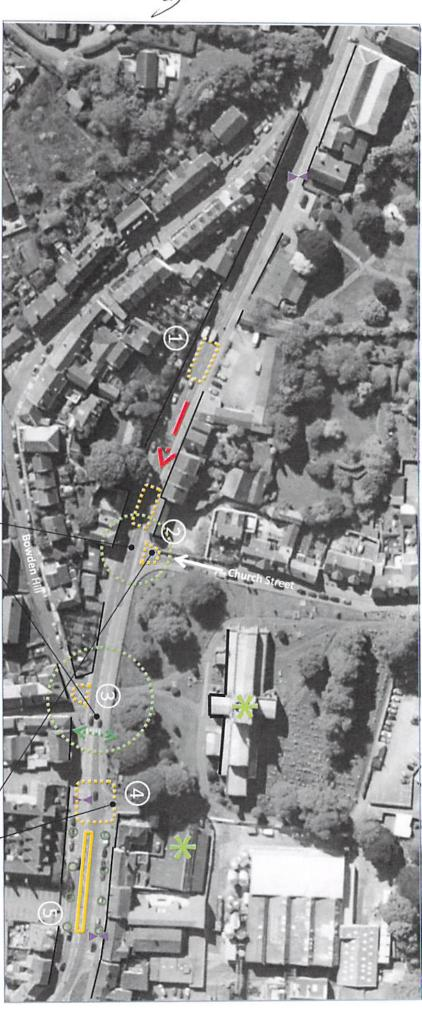
8 - Placemarker near Church 7 - Street reduction measure near Pelican crossing

Example of central median and street trees (Preston, Lancs)





Example of shared surface junction and informal pedestrian crossing



Design Concept – Haywards & Church

This areas contains a large number of civic uses including a school, art centre, community centre and large church. The resulting pedestrian footway will benefit from speed reduction, crossing enhancements and a series of placemaking schemes to reinforce the nature of this area for civic uses.

Key Measures

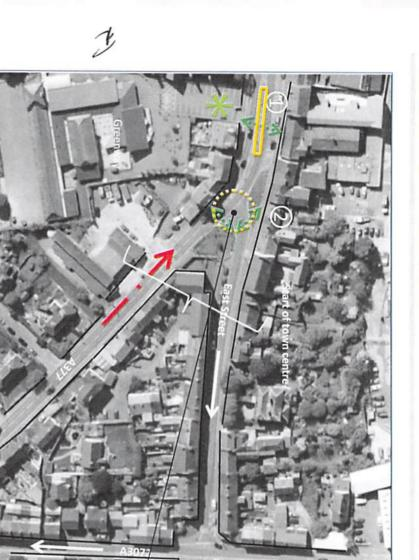
- 1 Speed reduction
- 2 Side road entry treatment & gateway public realm / landscape
- 3 Major gateway public realm scheme
- 4 Changes to junction control
- 5 Central median with street trees to parking



Example of Gateway public realm to slows traffic (Gloucester Docks)




Side road entry treatment and carriageway reduction (Tiverton)



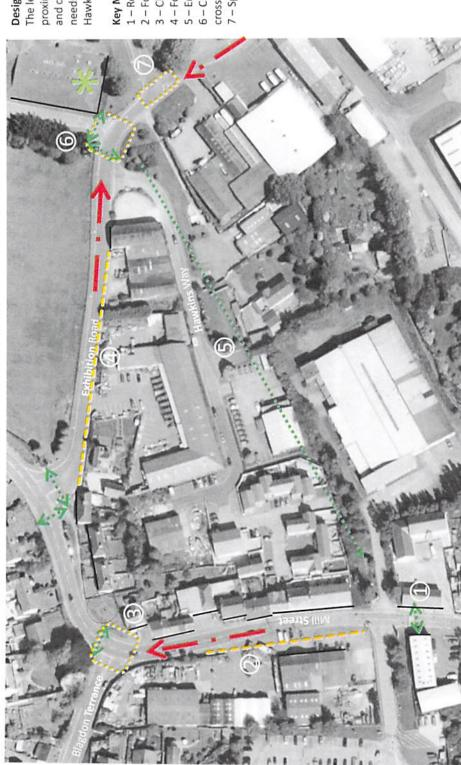
Design Concept - Eastern Approach

This important gateway zone exhibits much traffic turning and will benefit from a implied mini roundabout or roundel to crossing and slow main road traffic. better manage turning traffic, allow informal pedestrian

- Key Measures 1 Central Median
- 2 Change of junction control (roundel)3 change of junction control
- 4 Public realm gateway



Example of roundel junction (Poynton)



Design Concept - Leisure Centre Area

The leisure centre area suffers from longer proximity to the town centre and poor walking and crossing environments. Footway continuity needs to be improved and the legibility via Hawkins Way route.

Key Measures

- 1 Retain zebra.
- 2 Footway continuity enhancement.
- 3 Change junction form and crossing.
- 4 Footway continuity enhancement. 5 – Enhance legibility of walking route.
- 6 Change junction form (roundel?) and
- 7 Speed reduction control

The second of th

Contact

Jonathan Tricker 07917 436933 jontricker@philjonesassociates.co.uk

18 July 2016 (2016-2017)

Crediton Town Council PAYMENTS LIST

Voucher	Code	Date	Minute	Bank	Cheque No	Description	Supplier V	'AT Type	Net	VAT	Total
110	Postage	22/06/2016		Petty Cash	pettycash	Postage - Stamps	Post Office Ltd	E	13.20	0.00	13.20
111	· <i>a</i> -	23/06/2016		Petty Cash	pettycash	Postage - Stamps	Post Office Ltd	E	1.50	0.00	1.50
112	,	28/06/2016		Lloyds TSB curren	004450	CiCLA Registration	SLCC Enterprises Ltd	E	250.00	0.00	250.00
113	Postage	04/07/2016		Lloyds TSB curren	004451	Postage - Stamps	Post Office Ltd	E	55.00	0.00	55.00
114	Exhibition Road - Water	01/07/2016		Lloyds TSB curren	DD	Exhibition Road - Water	South West Water	Ε	36.22	0.00	36.22
115	Telephone Charges	04/07/2016		Lloyds TSB curren	DD	Telephone Charges	BT	S	93.81	18.76	112.57
116	Other	19/07/2016		Lloyds TSB curren	004452	Town Crier - Gown Altera	Ms C Kelly	E	35.00	0.00	35.00
117	Staff/Councillor Training	19/07/2016		Lloyds TSB curren	004453	Social Model of Disability	The Turning Tides Pro	oie E	150.00	0.00	150.00
	Stationery	19/07/2016		Lloyds TSB curren	004454	Stationery	Devon Commercial St	-	20.29	4.06	24.35
119	Exhibition Road - Maint	19/07/2016		Lloyds TSB curren	004455	Exhibition Road - Rubbist	Mr J Tape	E	240.00	0.00	240.00
120	People's Park - Grass Cı	19/07/2016		Lloyds TSB curren	004456	Peoples Park - Grass Cutt	•	S	190.00	38.00	228.00
121	Photocopier/Printing Ch	19/07/2016		Lloyds TSB curren	004457	Redvers Ramble - Poster:	Hedgerow Printing Ltd	_	17.00	3.40	20.40
122	Photocopier/Printing Ch	19/07/2016		Lloyds TSB curren	004457	Redvers Ramble - Leaflet	Hedgerow Printing Ltd	-	98.00	0.00	98.00
123	Street Furniture	19/07/2016		Lloyds TSB curren	004458	Bench repairs	A R Davey Ltd	S	306.00	61.20	367.20
124	Newsletter	19/07/2016		Lloyds TSB curren	004459	Newsletter Printing	Hedgerow Printing Ltd	_	114.00	0.00	114.00
125	Photocopier/Printing Ch	19/07/2016		Lloyds TSB curren	004460	Redvers Ramble - Posters	Hedgerow Printing Ltd	_	15.00	3.00	18.00
126	Telephone Charges	19/07/2016		Lloyds TSB curren	004461	Telephone Charges	BT	S	14.88	2.98	17.86
127	Exhibition Road - Mainta	19/07/2016		Lloyds TSB curren		Exhibition Road - mainter	Urban and Rural Tree	•	50.00	10.00	60.00
128	IT Support	19/07/2016		Lloyds TSB curren	004463	IT Support	Mid Devon District Cor		180.00	36.00	216.00
129	Councillor/Clerk Expens	19/07/2016		Lloyds TSB curren	004464	Councillor Expenses	Mr Frank Letch	E.	18.45	0.00	18.45
130	Councillor/Clerk Expens	19/07/2016		Lloyds TSB curren	004465	Councillor Expenses	Mr Michael Szabo	E	10.55	0.00	10.55
131	Other	19/07/2016		Lloyds TSB curren	004466	Land Registry Fees	Mrs C Dalley (HM Land	_	24.00	0.00	24.00
132	Councillor/Clerk Expens	19/07/2016		Lloyds TSB curren	004467	Travel Expenses	Miss Emma Lucas	E	9.45	0.00	9.45
133	Subscriptions	19/07/2016		Lloyds TSB curren	004468	Local Councils Award Sch	NALC	S	50.00	10.00	60.00
134	Photocopier/Printing Ch	19/07/2016		Lloyds TSB curren	004469	Printing Charges	Concorde	S	53.94	10.79	64.73
135	Photocopier/Printing Ch	19/07/2016		Lloyds TSB curren		Printing Charges	Concorde	5	33.07	6.61	39.68
136	Councillor/Clerk Expens	19/07/2016		Lloyds TSB curren		Staff expenses	Mrs S Blake	E	14.00	0.00	14.00
137	People's Park Maintenar	19/07/2016		Lloyds TSB curren	004472	Mounting of Pride in Park	John Lewis	F	60.00	0.00	60.00
	People's Park Maintenar			Lloyds TSB curren	· · · -	Planter for grit - Peoples	Mrs C Dalley (Ebay)	E	57.50	0.00	57.50
	General Fund	19/07/2016		Lloyds TSB curren	004474	Town Square tree edging	Mole Avon Trading Ltd	_	37.50 37.50	7.50	45.00
140	Small works/Various	19/07/2016		Lloyds TSB curren		Fixings	Adams Home Hardwai		37.30 8.47	1.68	10.15
		-		,				-	0.7/	1.00	10.15
							Total		2,256.83	213.98	2,470.81



Crediton Town Council RECEIPTS LIST

278.79	0.00	278.79	Total	=						
15.00	0.00	15.00	E	Lloyds Bank	Bank Charges - Refund	bacs	Lloyds TSB curren bacs		18/07/2016	34 Other
6.79	0.00	6.79	m	Lloyds Bank	Bank Interest	bacs	Lloyds TSB precep		ur 11/07/2016	33 Interest on bank accour 11/07/2016
207.00	0.00	207.00	ct Coun E	Mid Devon Distric	Service Charge - April & I	pacs S	Lloyds TSB precep		12/07/2016	32 Office Service Charge
50.00	0.00	50.00	e Co E	Fly Fishing Tackle Co	Flower Tower Sponsorshi	bacs	Lloyds TSB curren bacs		·T 08/07/2016	31 Floral Crediton Flower T 08/07/2016
Tot	VAT	Net	VAT Type	Customer	Description	Receipt No	Bank	Minute	Date	Voucher Code
		:							7	

N,

Crediton Town Council TRANSFERS

Date	Desc	From	То	Amount
19/04/2016	Bank to Bank Transfer	Lloyds TSB precept a/c (Lloyds TSB current a/c (50,000.00
17/05/2016	Bank to Bank Transfer	Lloyds TSB reserve a/c (Lloyds TSB current a/c (50,000.00
17/05/2016	Bank to Bank Transfer	Lloyds TSB current a/c 0	Cambridge & Counties	50,000.00
17/05/2016	Bank to Bank Transfer	Lloyds TSB current a/c (Petty Cash	70.27
22/06/2016	Bank to Bank Transfer	Lloyds TSB precept a/c (Lloyds TSB current a/c (25,000.00
			Total	175,070.27



Crediton Town Council

<u></u>	Crediton Town Co		
	Bank Reconciliation at 19/07/2016		
	Cash in Hand 01/04/2016		
			160,713.95
	ADD		
	Receipts 01/04/2016 - 19/07/2016		113,911.65
	SUBTRACT		274,625.60
	Payments 01/04/2016 - 19/07/2016		49,668.85
A	Cash in Hand 19/07/2016 (per Cash Book)		224,956.75
	Cash in hand per Bank Statements		
	Cash Lloyds TSB current a/c 034522 18/07/2016 Lloyds TSB precept a/c 034525 18/07/2016 Lloyds TSB reserve a/c 067835 Petty Cash Cambridge & Counties 18/07/2016	0.00 31,714.96 145,714.96 50.34 78.81 50,000.00	
	Loss uppresented shorters		227,559.07
	Less unpresented cheques As attached		2,602.32
	Plus unpresented receipts As attached		224,956.75
В	Adjusted Bank Balance		0.00 224,956.75
	A = B Checks out OK		
L			

p



Mrs C. Dalley

- Last logged on 15 July 16 at 12:16 PM

Settings

Log off

BUSINESS ACCOUNT 30-93-14 03452274 CREDITON TOWN COUNCIL

£ 31,714.96 Current balance

£31,714.96 Available funds

BUS BANK INSTANT 30-93-14 06783514 CREDITON TOWN COUNCIL

£ 50.34 Balance

BUS BANK INSTANT 30-93-14 03452509 CREDITON TOWN COUNCIL

£ 145,714.96 Balance

Business ToolBox

Tools to help you start up, manage and grow your business

p

Outstanding Debts as at 18th July 2016

Invoice Date	Invoice Number	Amount	In relation to
Jul-16			
Exhibition Road		£3.35	i
TOTAL AMOUNT OUTSTAND	DING	£3.35	

p

1,500.00

Year To Date Budget 2016-2017

1,500

Repair of Brick planters

EXPENDITURE	Budget	April	May	June	July	August	Sept	%Budget	Remaining	Total Spend
Administration	11,108	337.98	845.03	688.40	701.59			23.2	8,535.00	2,573.00
Council & Councillors	9,260	1,043.72	1,032.07	598.93	376.45			33.0	6,208.83	3,051.17
Property & Parks	24,390	2,385.00	3,516.49	809.38	1,083.07			32.0	16,596.06	7,793.94
Insurance	2,500		1,792.67					71.7	707.33	1,792.67
Parish Paths (P3)	0			258.54					-258.54	258.54
Grants	20,000	15,060.00	547.50					78.0	4,392.50	15,607.50
Amenities	23,100		190.43	560.27				3.2	22,349.30	750.70
Localism Projects	27,824							-	27,824.00	-
Sub Total	118,182	18,827	7,924	2,916	2,161	0	0	26.9	86,354.48	31,827.52
Salaries/PAYE/NI	Budget							%Budget	Balance	Total Spend
Salaries	52,321		3,593.50	4,178.85						7,772.35
PAYE/NI	7,221		309.32	309.32						618.64
Pension Payments	10,987		747.45	747.45						1,494.90
Sub Total	70,529		4,650.27	5,235.62	-	-		14.0	60,643.11	9,885.89
										.,,,,,,,,,,,,,,,,,,,,,,,,,,,,,,,,,,,,,,
Budget Spend	188,711.00	18,826.70	12,574.46	8,151.14	2,161.11			22.1	146,997.59	41,713.41
Ear Marked Reserves/Project Fu	nds									1
TAP Fund Grants	0								0.00	- 1
Wildlife Garden	289	104.00	55.03					55.0	129.97	159.03
Neighbourhood Plan	4,650								4,650.00	-
Allotments	1,747							-	1,747.00	-
Street Furniture & Small Works	691			881.50				127.6	-190.50	881.50
Upper Deck	1,740							-	1,740.00	
General Fund	47,117	358.80	3,461.06	1,073.76	45.00			10.5	42,178.01	4,938.62
War Memorial - Pointing	394								394.00	-
Election Expenses	6,497							_	6,497.00	
Economic Development	7,710								7,710.00	-
Christmas Lights Repair/Renewal	4,562		259.80					5.7	4,302.20	259.80
Christmas in Crediton (donations	519									
Localism Projects	20,000							-	20,000.00	
Feasibility Study	2,445								2,445.00	
Band Stand	500		392.89					78.6	107.11	392.89
Tesco Community Fund	895								895.00	
P3 Parish paths	1,212								1,212.00	
Floral Crediton	2,344								2,344.00	
Town Clock	500								500.00	
Premises	2,200							-	2,200.00	
CCTV	2,000							-	2,000.00	-
Boniface Statue	1,500							-	1,500.00	
War Memorial (General)	2,500							-	2,500.00	-
Mayors Chain	1,000							-	1,000.00	-
	1,000							-	1,000.00	



3,000							-	3,000.00	-
100							-	100.00	
2,500							-	2,500.00	-
5,000							-	5,000.00	
343							-	343.00	
6							-	6.00	
15,000							-	15,000.00	
140,461	462.80	4,168.78	1,955.26	45.00	-	-			6,631.84
					11				
aid									
1,324		1,323.60							1,323.60
70									
1,394	-	1,323.60	-	-	-				1,323.60
330,565.71	19,289.50	18,066.84	10,106.40	2,206.11		190	S THE	280,896.86	49,668.85
	2,500 5,000 343 6 15,000 140,461 aid 1,324 70 1,394	100 2,500 5,000 343 6 15,000 140,461 462.80 aid 1,324 70 1,394	100 2,500 5,000 343 6 15,000 140,461 462.80 4,168.78 aid 1,324 1,323.60 70 1,394 - 1,323.60	100 2,500 5,000 343 6 15,000 140,461 462.80 4,168.78 1,955.26 aid 1,324 1,323.60 70 1,394 - 1,323.60 -	100 2,500 5,000 343 6 15,000 140,461 462.80 4,168.78 1,955.26 45.00 aid 1,324 1,323.60 70 1,394 - 1,323.60	100 2,500 5,000 343 6 15,000 140,461 462.80 4,168.78 1,955.26 45.00 - aid 1,324 1,323.60 70 1,394 - 1,323.60	100 2,500 5,000 343 6 15,000 140,461 462.80 4,168.78 1,955.26 45.00 aid 1,324 1,323.60 70 1,394 - 1,323.60	100	100 2,500 5,000 5,000 343 - 343,00 6 - 6,00 15,000 140,461 462.80 4,168.78 1,955.26 45.00



INCOME	Budget	April	May	June	July	August	Sept	%Budget	Balance	Total Income
Administration	60	8.27	9.01	7.79	21.79			78.1	13.14	46.86
Council & Councillors	0		-					#DIV/0!	0.00	
Property & Parks	4,481	24.26	13.10	4.75	207.00			5.6	4,231.89	249.11
Insurance	0							#DIV/0!	0.00	
Parish Paths (P3)	0	250.00						#DIV/0!	-250.00	250.00
Grants	0							#DIV/0!	0.00	-
Amenities	3,200	100.00	360.00	50.00	50.00			17.5	2,640.00	560.00
VAT Repayment	6,500		5,920.68					91.1	579.32	5,920.68
Sponsorship	0							#DIV/0!	0.00	-
Precept	193,234	96,616.93						50.0	96,616.93	96,616.93
Council Tax Support Grant	6,236	3,118.07						50.0	3,118.07	3,118.07
Salaries (Transitional Grant)	0	7,000.00						#DIV/0!	-7,000.00	7,000.00
TAP Fund Grants	0							#DIV/0!	0.00	-
Neighbourhood Plan	0							#DIV/0!	0.00	
Peoples Park Wildlife Garden	0									
Earmarked Reserve (Tesco Fund	0		150.00							
Sub Total	213,711	107,117.53	6,452.79	62.54	278.79	-	-	53.3	99,799.35	113,911.65
Total Income	£213,711	£107,117.53	£6,452.79	£63	£279	£0	£0	53.3	£99,799.35	£113,911.65